### South Pomfret Village Scoping Study

## Alternatives Presentation & Public Meeting

November 29<sup>th</sup>, 2022 7 PM







#### PROJECT TEAM INTRODUCTIONS

- Jonathan Harrington, Municipal Project Manager
- Jenn Conley, PE, PTOE | VHB Project Manager
- Karen Sentoff | Technical Lead
- Rose O'Brien | Public Outreach



### Agenda

Introductions				
Project Scope & Schedule				
Q Purpose & Need				
Local Concerns Meeting Takeaways				
sto 🛧 🚗 Alternative 1				
stative 2				
stative 3				
🖧 🛧 🚗 Alternative 4				
😤 Public Input				
Next Steps				

#### SCOPE AND SCHEDULE

	Project Kickoff Meeting	May 2022
	<b>Base Mapping/Existing Conditions</b>	In Progress
	<b>Resource Constraints &amp; Permitting Assessment</b>	In Progress
40	Local Concerns Meeting	September 15th, 2022
	<b>Develop Conceptual Alternatives</b>	September- November 2022
	<b>Alternatives Presentation Meeting</b>	Today
	Draft Scoping Report	December 2022
<b>A</b> D	Final Public Meeting	January 2023
	Final Scoping Report	February 2023

#### PROJECT PURPOSE



The purpose of the South Pomfret Village Scoping Study is to identify opportunities to **improve connectivity** throughout the Village and evaluate design alternatives that will **improve safety and mobility** for all users while **maintaining the livability and historic aesthetic** of the Village.



#### **PROJECT NEEDS**



#### IMPROVE PEDESTRIAN AND BICYCLIST MOBILITY AND SAFETY

The lack of dedicated space for pedestrians and bicyclists, in addition to very few crossing opportunities, greatly limits connectivity throughout the Village. Due to existing conditions, vulnerable road users have limited safe access to local businesses, educational resources, and recreational opportunities and are exposed to potential traffic conflicts.



#### **IMPROVE TRAFFIC CIRCULATION AND SAFETY**

Current traffic patterns lack delineated travel ways, parking, turning radii, and access management - all of which enable higher vehicle operating speeds through the Village and limit intuitive access for users.



#### **Study Area**

- Intersection of Stage Road, Pomfret Road, and Library Street
- Project Boundaries:
  - Saskadena Six Ski Resort
  - Artistree Arts Community Center
  - 1806 Pomfret Road



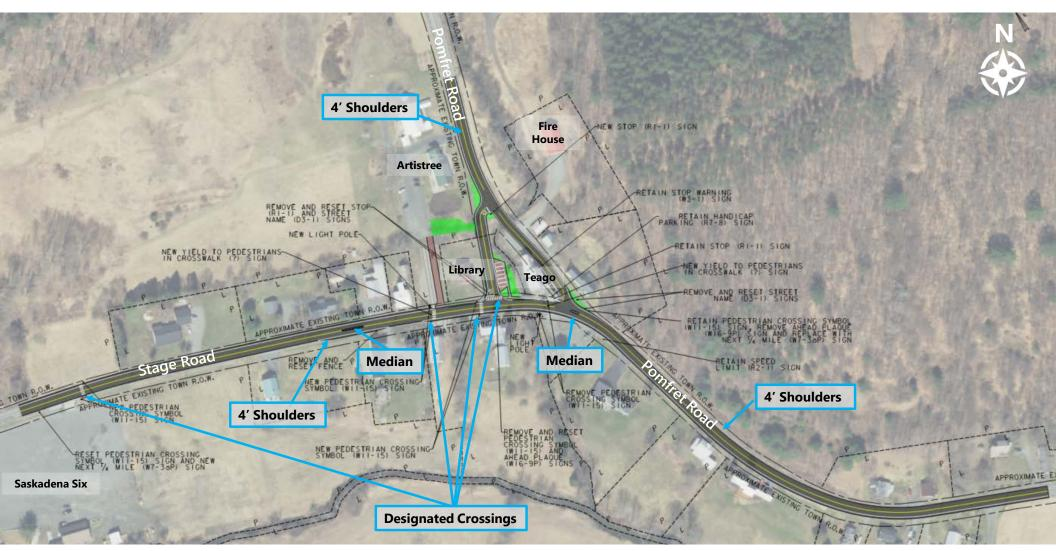
#### Local Concerns Meeting Recap

- Draft Project Purpose
- Existing Conditions
- Public Feedback
  - Property Impact Concerns
  - Speeding Concerns
  - Pedestrian and Bicyclist Safety Concerns
  - Lack of Lighting
  - Intersection Safety Concerns



#### **Conceptual Alternatives & Evaluation**












LOOKING EAST ON STAGE ROAD

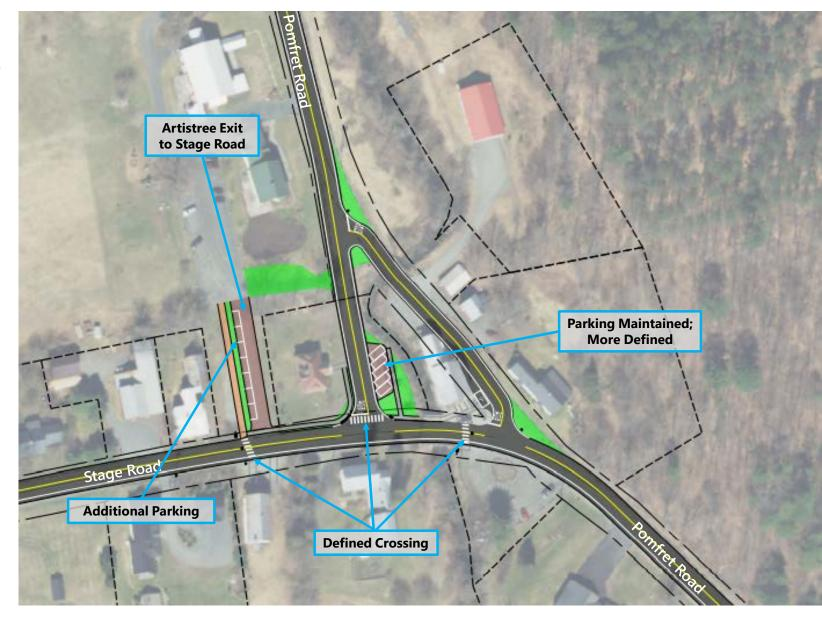

















LOOKING EAST ON STAGE ROAD





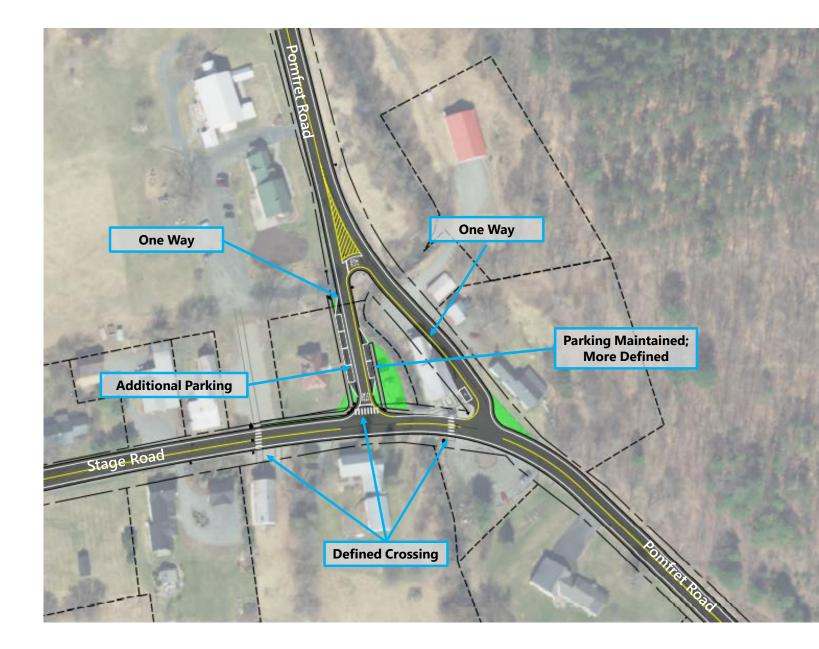


ES21

#### ES21 update with alternatives for pomfret Elisabeth Sundberg, 11/18/2022













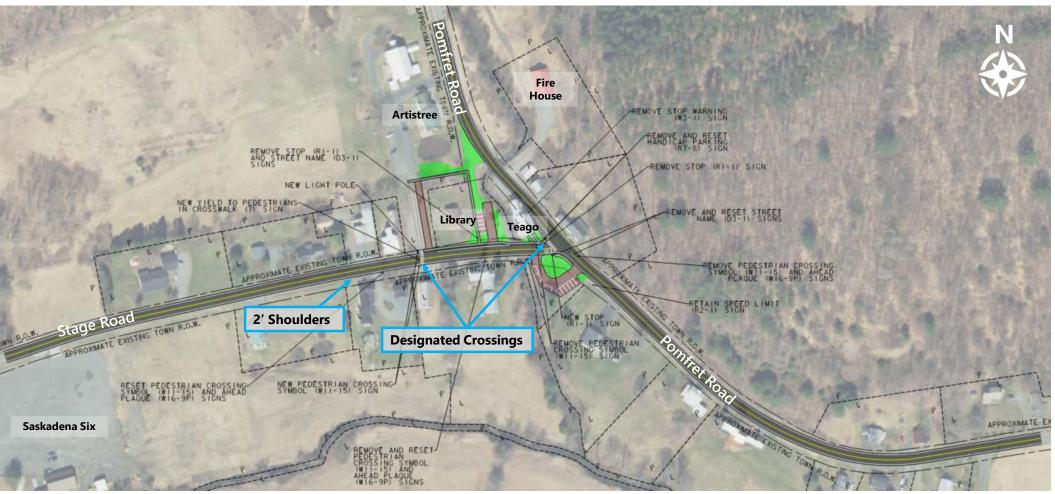
LOOKING EAST ON STAGE ROAD

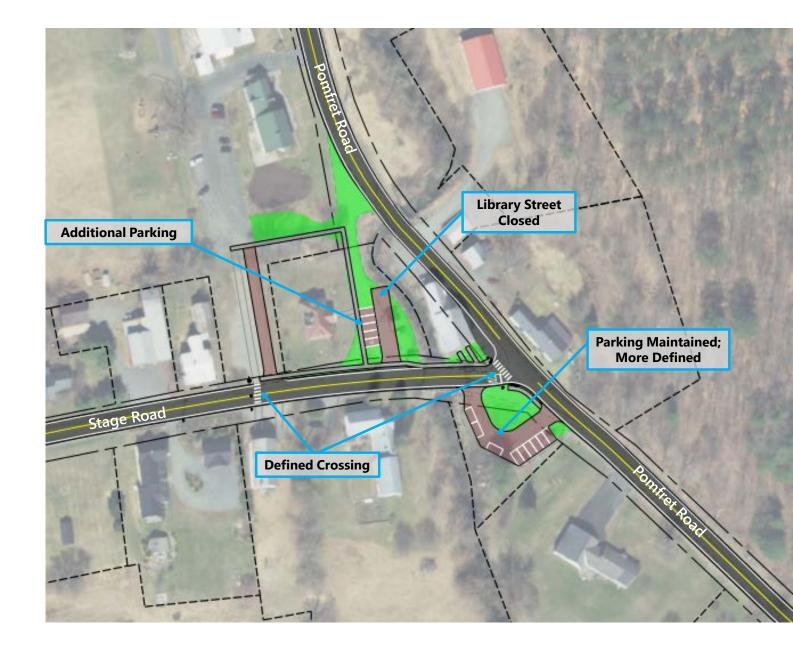

















LOOKING EAST ON STAGE ROAD









#### **Evaluation Matrix – Cost, Safety and Community Character**

	Alternative 1	Alternative 2	Alternative 3	Alternative 4		
Evaluation Matrix	Library Street tees into Pomfret Road and Stage Road, Medians on Stage and Pomfret approaches, Aristree exit to Stage Road, Alternating 4' Shoulders on Stage Road	Pomfret Road tees into Library Street, Artistree exit to Stage Road with Parking, 4' Shoulder Southside on Stage Road	One-way Pair for Pomfret Road and Library Street, Parallel Parking both sides Library Street, 4' Shoulders on Stage Road	Library Street closed to traffic, Stage Roads tee into Pomfret Road, 2' Shoulders on Stage Road		
Cost	-		-			
Relative Cost Scale	\$484,043	\$476,422	\$509,466	\$516,640		
Safety & Mobility	Safety & Mobility					
Pedestrian Access & Safety	Improved	Improved	Improved	Improved		
Bicyclist Access & Safety	Slighty Improved	Slightly Improved	Improved	Slightly Improved		
Vehicle Safety Improved		Improved	Improved	Improved		
Community Character						
Aesthetics	Improved	Improved	Improved	Improved		
Satisfies Purpose & Need	Yes	Yes	Yes	Yes		

#### **Evaluation Matrix – Anticipated Impacts**

	Alternative 1	Alternative 2	Alternative 3	Alternative 4			
	Library Street tees into Pomfret						
	Road and Stage Road, Medians		One-way Pair for Pomfret Road				
Evaluation Matrix	on Stage and Pomfret	Pomfret Road tees into Library	and Library Street, Parallel	Library Street closed to traffic,			
	approaches, Aristree exit to	Street, Artistree exit to Stage	Parking both sides Library	Stage Roads tee into Pomfret			
	Stage Road, Alternating 4'	Road with Parking, 4' Shoulder	Street, 4' Shoulders on Stage	Road, 2' Shoulders on Stage			
	Shoulders on Stage Road	Southside on Stage Road	Road	Road			
Impacts							
	Moderate - Library Street	Moderate - Library Street		Moderate - Library Street			
	and Aristree Driveway	and Aristree Driveway	Minor - Library Street	and Aristree Driveway			
ROW Impacts	reconfiguration	reconfiguration		Reconfiguration			
Utility Impacts	Moderate	Moderate	High	Moderate			
Agricultural Lands	None	None	None	None			
Archaeological	Minor	Minor	Minor	Minor			
Historic	Required	Required	Required	Required			
Fish & Wildlife	None	None	None	None			
Rare Threatened & Endangered Species	None	None	None	None			
Public Lands - Sect. 4(f)	Required - Library	Required - Library	Required - Library	Required - Library			
Wetlands	None	None	None	None			
New Impervious Surfaces	Minor	Minor	Moderate	Minor			

#### **Evaluation Matrix – Anticipated Permitting**

	Alternative 1	Alternative 2	Alternative 3	Alternative 4
	Library Street tees into			
	Pomfret Road and Stage			
Evaluation Matrix	Road, Medians on Stage	Pomfret Road tees into	One-way Pair for Pomfret	
	and Pomfret approaches,	Library Street, Artistree exit		Library Street closed to
		to Stage Road with Parking,	-	traffic, Stage Roads tee into
	Alternating 4' Shoulders on	4' Shoulder Southside on	Library Street, 4' Shoulders	Pomfret Road, 2' Shoulders
	Stage Road	Stage Road	on Stage Road	on Stage Road
Permitting				
Act 250	Not Applicable	Not Applicable	Not Applicable	Not Applicable
Section 404 - Wetlands (USACOE)	Not Applicable	Not Applicable	Not Applicable	Not Applicable
Section 401 Water Quality Certification	Not Applicable	Not Applicable	Not Applicable	Not Applicable
State Wetlands Permit	Not Applicable	Not Applicable	Not Applicable	Not Applicable
Stream Alteration Permit	Potential	Potential	Potential	Potential
Construction Phase Storm Water Discharge Permit (General				
Permit 3-9020)	Not Anticipated	Not Anticipated	Not Anticipated	Not Anticipated
Operational Phase Storm Water Discharge Permit (General				
Permit 3-9015)	Not Anticipated	Not Anticipated	Not Anticipated	Not Anticipated
Lakes & Ponds	Not Applicable	Not Applicable	Not Applicable	Not Applicable
Rare, Threatened, and Endangered Species	Not Anticipated	Not Anticipated	Not Anticipated	Not Anticipated
Section 1111 Permit	Not Applicable	Not Applicable	Not Applicable	Not Applicable

# **Public Input**





### Questions? Comments?







#### **Stay Connected!**



Jenn Conley, Project Manager jconley@vhb.com 802.497.6191